

# **PUBLIC NOTICE**

US Army Corps of Engineers New York District Jacob K. Javits Federal Building New York, N.Y. 10278-0090 ATTN: Regulatory Branch

In replying refer to:
Public Notice Number: NAN-2022-00684-EMI
Issue Date:
Expiration Date:

## To Whom It May Concern:

The New York District, Corps of Engineers has received an application for a Department of the Army permit pursuant to Section 10 of the Rivers and Harbors Act of 1899 (33 U.S.C. 403) and Section 404 of the Clean Water Act (33. U.S.C. 1344).

APPLICANT: Long Neck Royal Canal Association

316 Royal Avenue

Flanders, New York 11901

ACTIVITY: Ten-Year Maintenance Dredging with Beach Placement

WATERWAY: Reeves Bay and Long Neck Royal Canal

LOCATION: Flanders, Town of Southampton, Suffolk County, New York

A detailed description and plans of the applicant's activity are enclosed to assist in your review.

The decision whether to issue a permit will be based on an evaluation of the probable impact including cumulative impacts of the proposed activity on the public interest. That decision will reflect the national concern for both protection and utilization of important resources. The benefit which reasonably may be expected to accrue from the proposal must be balanced against its reasonably foreseeable detriments. All factors which may be relevant to the proposal will be considered including the cumulative effects thereof; among those are conservation, economics, aesthetics, general environmental concerns, wetlands, historic properties, fish and wildlife values, flood hazards, floodplain values, land use, navigation, shoreline erosion and accretion, recreation, water supply and conservation, water quality, energy needs, safety, food and fiber production, mineral needs, considerations of property ownership and, in general, the needs and welfare of the people.

The Corps of Engineers is soliciting comments from the public; Federal, state, and local agencies and officials; Indian Tribes; and other interested parties in order to consider and evaluate the impacts of this proposed activity. Any comments received will be considered by the Corps of Engineers to determine whether to issue, modify, condition or deny a permit for this proposal. To make this decision, comments are used to assess impacts on endangered species, historic properties, water quality, general environmental effects, and the other public interest factors listed above. Comments are used in preparation of an Environmental Assessment and/or an Environmental Impact Statement pursuant to the National Environmental Policy Act. Comments are also used to determine the need for a public hearing and to determine the overall public interest of the proposed activity.

ALL COMMENTS REGARDING THE PERMIT APPLICATION MUST BE PREPARED IN WRITING AND EMAILED TO REACH THIS OFFICE BEFORE THE EXPIRATION DATE OF THIS NOTICE,

#### CENAN-OP-RE PUBLIC NOTICE NO. NAN-2022-00684-EMI

otherwise, it will be presumed that there are no objections to the activity.

Comments submitted in response to this notice will be fully considered during the public interest review for this permit application. Comments provided will become part of the public record for this permit application. All written comments, including contact information, will be made a part of the administrative record, available to the public under the Freedom of Information Act. The Administrative Record, or portions thereof, may also be posted on a Corps of Engineers internet web site. Due to resource limitations, this office will normally not acknowledge the receipt of comments or respond to individual letters of comment.

Any person may request, in writing, before this public notice expires, that a public hearing be held to collect information necessary to consider this application. Requests for public hearings shall state, with particularity, the reasons why a public hearing should be held. It should be noted that information submitted by email is considered just as carefully in the permit decision process and bears the same weight as that furnished at a public hearing.

Our preliminary determination is that the activity for which authorization is sought herein is not likely to affect any Federally endangered or threatened species or their critical habitat. However, pursuant to Section 7 of the Endangered Species Act (16 U.S.C. 1531), the District Engineer is consulting with the appropriate Federal agency to determine the presence of and potential impacts to listed species in the project area or their critical habitat.

The Magnuson-Stevens Fishery Conservation and Management Act, as amended by the Sustainable Fisheries Act (Public Law 104-267), requires all Federal agencies to consult with the National Oceanic and Atmospheric Administration Fisheries Service (NOAA/FS) on all actions, or proposed actions, permitted, funded, or undertaken by the agency, that may adversely affect Essential Fish Habitat (EFH). The proposed work, fully described in the attached work description, could cause the disruption of habitat for various lifestages of some EFH-designated species as a result of a temporary increase in turbidity during construction. However, the New York District has made the preliminary determination that the site-specific adverse effects are not likely to be substantial because it is expected that fish populations would avoid the small area of disturbance. Further consultation with NOAA/FS regarding EFH impacts and conservation recommendations is being conducted and will be concluded prior to the final decision.

Based upon a review of the latest published version of the National Register of Historic Places, there are no known sites eligible for, or included in, the Register within the permit area. Presently unknown archeological, scientific, prehistorical, or historical data may be lost by work accomplished under the required permit.

Reviews of activities pursuant to Section 404 of the Clean Water Act will include application of the guidelines promulgated by the Administrator, U.S. Environmental Protection Agency, under authority of Section 404 (b) of the Clean Water Act and the applicant will obtain a water quality certificate or waiver from the appropriate state agency in accordance with Section 401 of the Clean Water Act prior to a permit decision.

Pursuant to Section 307 (c) of the Coastal Zone Management Act of 1972 as amended [16 U.S.C. 1456 (c)], for activities under consideration that are located within the coastal zone of a state which has a federally approved coastal zone management program, the applicant has certified in the permit application that the activity complies with, and will be conducted in a manner that is consistent with, the approved state coastal zone management program. By this public notice, we are requesting the state's concurrence with, objection to, or waiver of the applicant's certification. No

# CENAN-OP-RE PUBLIC NOTICE NO. NAN-2022-00684-EMI

permit decision will be made until one of these actions occur. For activities within the coastal zone of New York State, the applicant's certification and accompanying information is available from the Consistency Coordinator, New York State Department of State, Division of Coastal Resources and Waterfront Revitalization, Coastal Zone Management Program, One Commerce Plaza, 99 Washington Avenue, Albany, New York 12231, Telephone (518) 474-6000. Comments regarding the applicant's certification, and copies of any letters to this office commenting upon this proposal, should be so addressed.

In addition to any required water quality certificate and coastal zone management program concurrence, the applicant has obtained or requested the following governmental authorization for the activity under consideration:

New York State Department of Environmental Conservation

It is requested that you communicate the foregoing information concerning the activity to any persons known by you to be interested and who did not receive a copy of this notice. Please send all comments and questions concerning this application to <a href="mailto:Christopher.W.Minck@usace.army.mil">Christopher.W.Minck@usace.army.mil</a>.

In order for us to better serve you, please complete our Customer Service Survey located at <a href="http://www.nan.usace.army.mil/Missions/Regulatory/CustomerSurvey.aspx">http://www.nan.usace.army.mil/Missions/Regulatory/CustomerSurvey.aspx</a>.

For more information on New York District Corps of Engineers programs, visit our website at <a href="http://www.nan.usace.army.mil">http://www.nan.usace.army.mil</a>.

FOR AND IN BEHALF OF Stephan A. Ryba Chief, Regulatory Branch

**Enclosures** 

# CENAN-OP-RE PUBLIC NOTICE NO. NAN-2022-00684-EMI

### **WORK DESCRIPTION**

The permit applicant, Long Neck Royal Canal Association, has requested Department of the Army (DA) authorization to conduct dredging, with ten-years maintenance with placement of all resultant dredged material at a designated beach placement area. The project is located at Reeves Bay and Long Neck Royal Canal in the Town of Southampton, Suffolk County, New York.

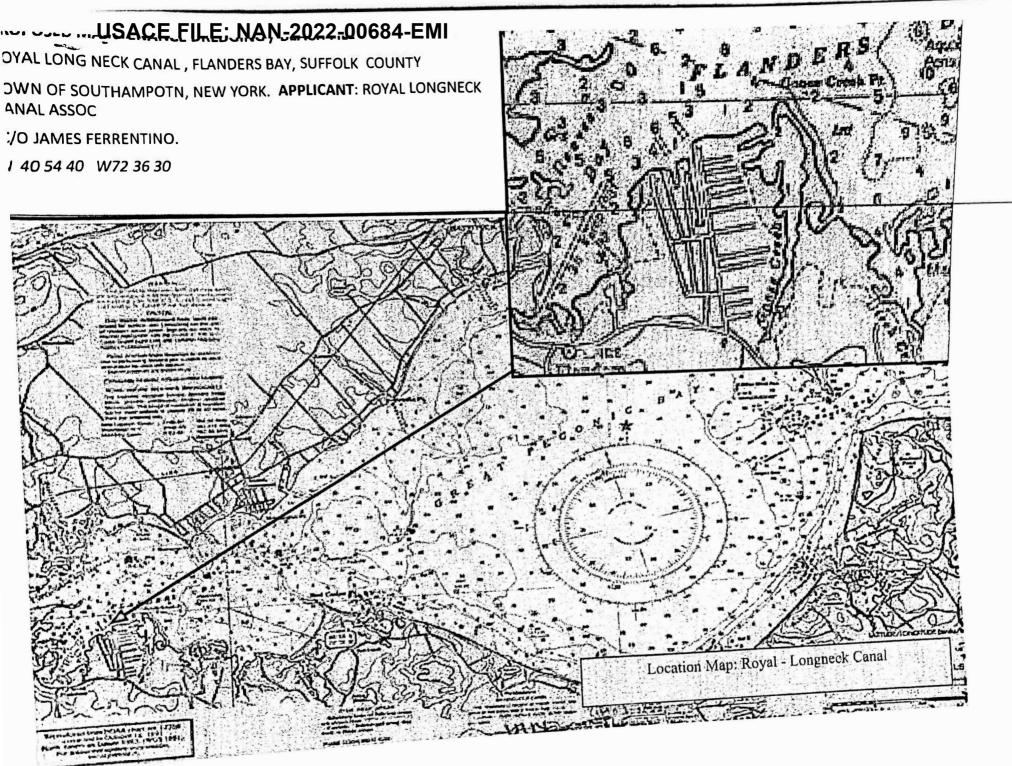
The proposed work would involve the following:

Dredge with ten-years maintenance, by hydraulic dredge, approximately 2,040 cubic yards (CY) of material from an approximately 75-foot-wide by 175-foot-long channel (Sections A-C) leading into the entrance of the bulkheaded canal an approximately 30-foot-wide by 75-foot-long channel (Section D) to a depth of four feet below the plane of Mean Low Water (MLW). The approximate slope of the channel would be 1 to 3. The dredged material would be placed at a beach area on the east side of the canal via a dredge pipeline. The dredged material would be placed over an approximately 0.25 acres area located approximately ten-feet landward of Spring High Water with return flow to the waterway.

The applicant plans to conduct two (2) additional dredging events within the ten-year maintenance dredging period removing a maximum of approximately 2,000 CY per event from within the same dredging area with the same beach placement location.

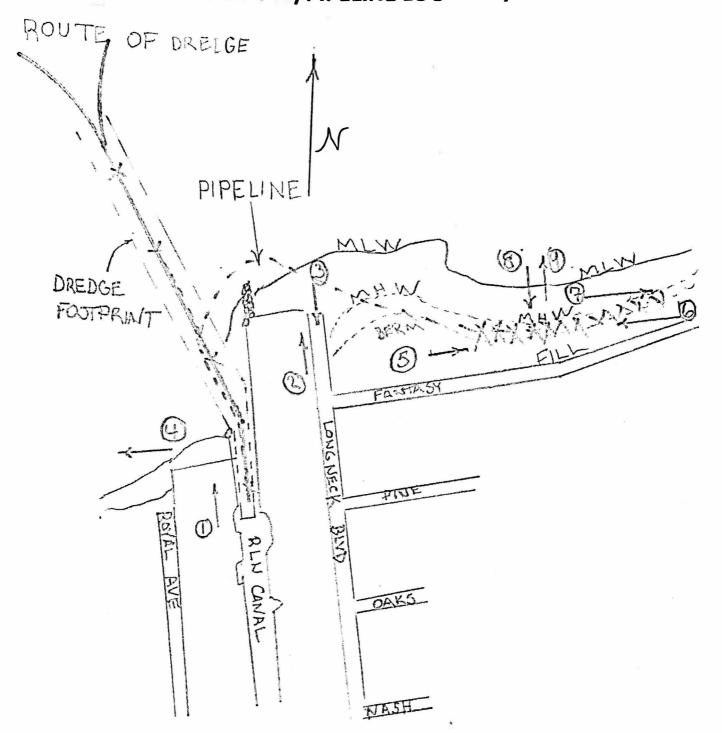
The applicant has stated that they have avoided, minimized, and mitigated for potential impacts proposed to the maximum extent practicable by limiting the dredged area to the minimum area required for safe and reasonable navigation of Long Neck Royal Canal and Reeves Bay. Any potential impacts would be temporary and would be offset by implementing best management practices associated with the proposed use of a hydraulic dredge and floating pipeline. The use of a hydraulic dredge and floating pipeline would provide the cleanest and least obtrusive method for sediment removal and transport, minimizing to the greatest extent possible any potential adverse effects to the aquatic environment.

The stated purpose of this project is to maintain safe navigable depths for vessel use in the waterway.



## USACE FILE: NAN-2022-00684-EMI

# EQUIPMENT ROUTE/PIPELINE LOCATON/PHOTO MAP



#### PROPOSED MAINTENANCE DREDGING / BEACH FILL

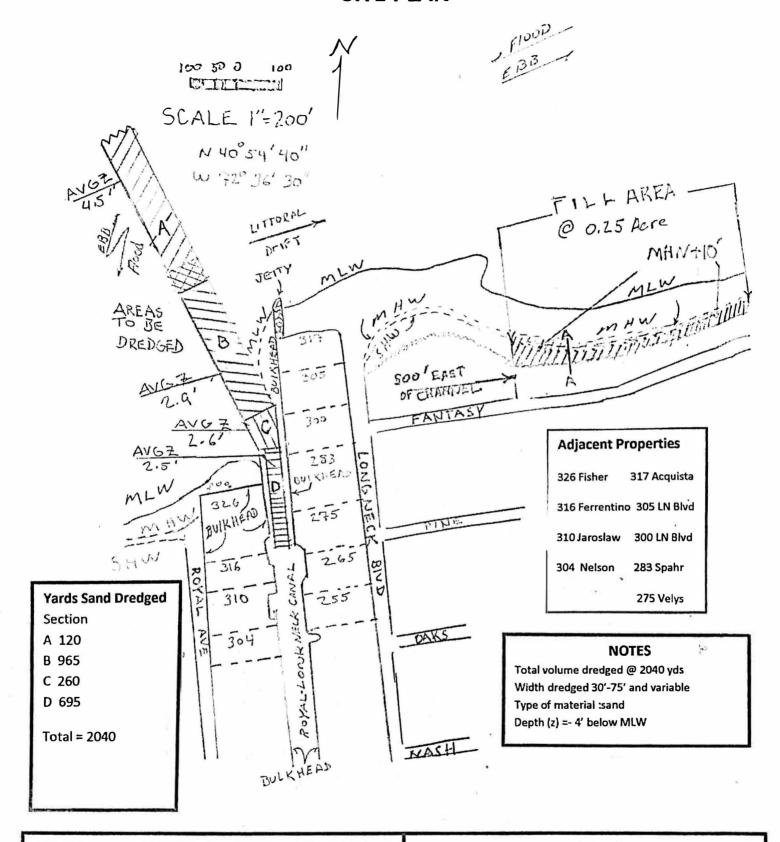
ROYAL LONG NECK CANAL, FLANDERS BAY, SUFFOLK COUNTY **NEW YORK.** 

N 405440 W723630

#### **EQUIPMENT ROUTE/PIPELINE LOCATON/PHOTO MAP**

**PURPOSE: NAVIGATION SAFETY TOWN OF SOUTHAMPOTN,** APPLICANT: ROYAL LONGNECK CANAL ASSOC.C/O JAMES **VOLUME OF SAND PLACED 2040 YDS.** FERRENTINO.

## USACE FILE: NAN-2022-00684-EMI SITE PLAN



## PROPOSED MAINTENANCE DREDGING / BEACH FILL

ROYAL LONG NECK CANAL, FLANDERS BAY, SUFFOLK COUNTY TOWN OF SOUTHAMPOTN, NEW YORK.

N 40 54 40 W72 36 30

#### SITE PLAN

**PURPOSE: NAVIGATION SAFETY.** 

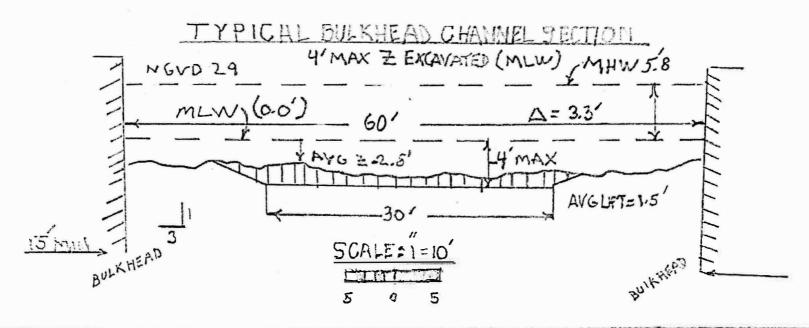
APPLICANT: ROYAL LONGNECK CANAL ASSOC.C/O JAMES

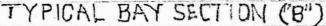
**FERRENTINO** 

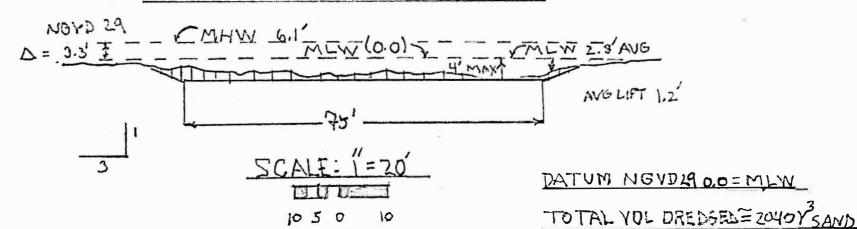
3 OF 5

## USACE FILE: NAN-2022-00684-EMI

## **DREDGE CROSS SECTION**







PROPOSED MAINTENANCE DREDGING / BEACH FILL

ROYAL LONG NECK CANAL , FLANDERS BAY, SUFFOLK COUNTY TOWN OF SOUTHAMPOTN, NEW YORK.

## DREDGING X SECTION VIEW

**PURPOSE: NAVIGATION SAFETY.** 

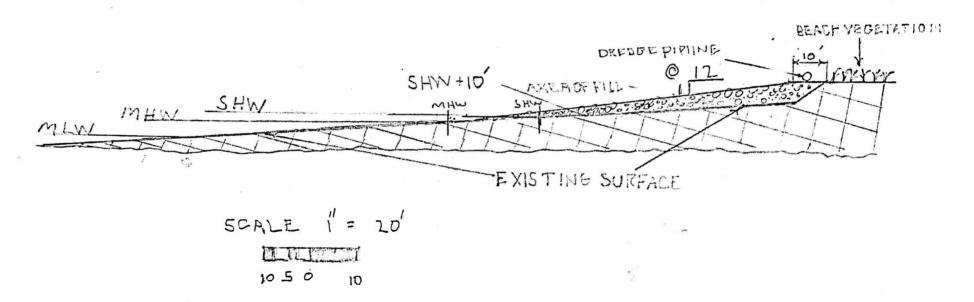
APPLICANT: ROYAL LONGNECK CANAL ASSOC.C/O JAMES

**FERRENTNO** 

4 **O**F 5

## **CROSS SECTION BEACH FILL**

TYPICAL BEACH FILL SECTION (A-A) SITE PIAN FILL TO CONFORM TO EXISTNG SHOKELINE PROFILE



## PROPOSED MAINTENANCE DREDGING / BEACH FILL

ROYAL LONG NECK CANAL , FLANDERS BAY, SUFFOLK COUNTY TOWN OF SOUTHAMPOTN, NEW YORK.

N 40 54 40 W72 36 30

#### **BEACH FILL X SECTION VIEW**

PURPOSE: BENEFICIAL USE OF DREDGED SAND.

**APPLICANT:** ROYAL LONGNECK CANAL ASSOC.C/O JAMES FERRENTINO. VOLUME OF SAND PLACED 2040 YDS.